
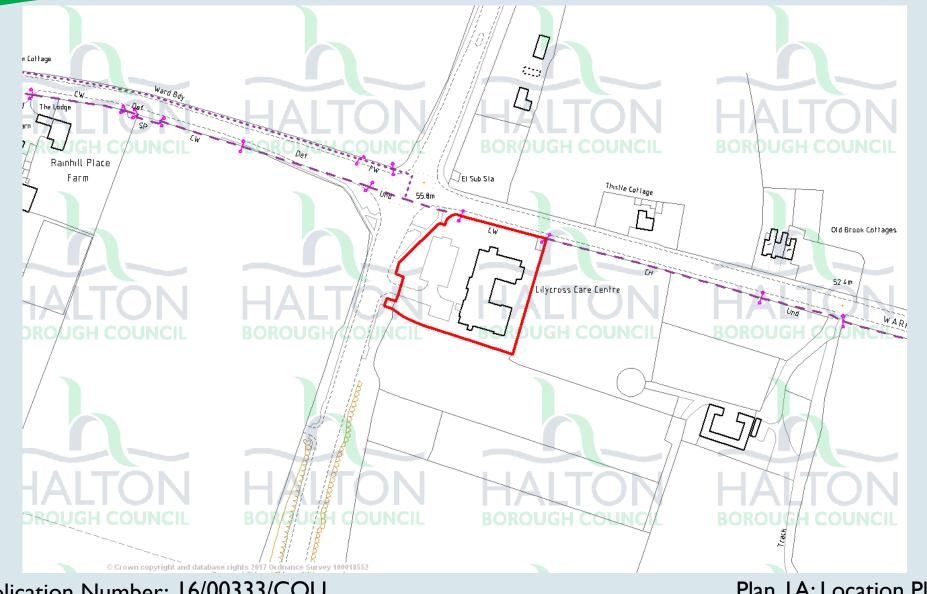


Development Control Committee 16th January 2017







Application Number: 16/00333/COU

Plan IA: Location Plan





Application Number: 16/00333/COU

Plan IB: Aerial Photograph





Application Number: 16/00272/FUL

Plan 2A: Location Plan





Application Number: 16/00272/FUL

Plan 2B: Development Area Plan



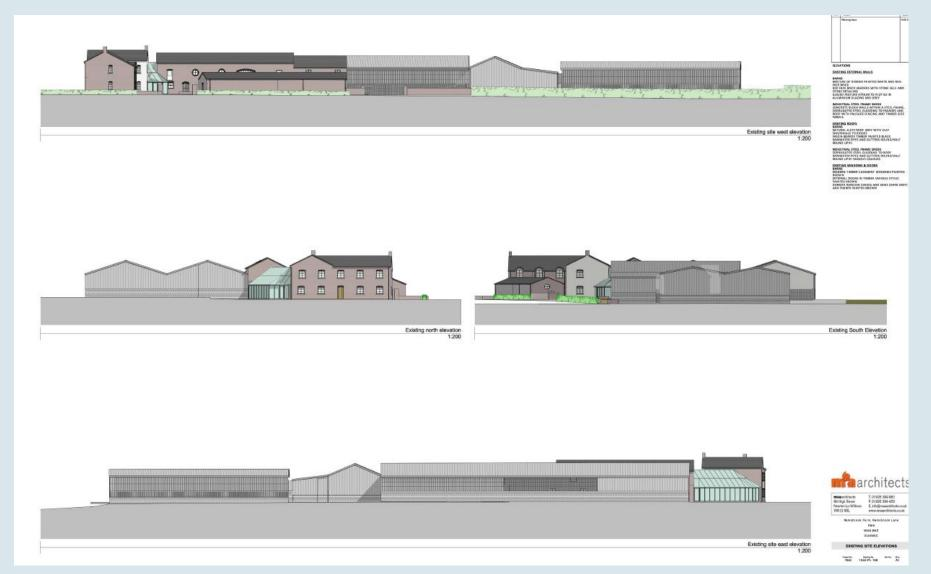


Application Number: 16/00272/FUL

Plan 2C: Proposed Site Plan







Application Number: 16/00272/FUL

Plan 2D: Existing Site Elevations





Application Number: 16/00272/FUL

Plan 2E: Proposed Roof Plan





Application Number: 16/00272/FUL

Plan 2F: Site Overview





Application Number: 16/00272/FUL

Plan 2G: Proposed Elevations (1)







Application Number: 16/00272/FUL

Plan 2H: Proposed Elevations (2)





Application Number: 16/00272/FUL

Plan 2I: Aerial Photograph